Interactive Data Visualization

Setting up Your Project

Notice

- **Author**
 - João Moura Pires (jmp@fct.unl.pt)

This material can be freely used for personal or academic purposes without any previous authorization from the author, provided that this notice is maintained/kept.

For commercial purposes the use of any part of this material requires the previous authorization from the author.



Phases overview

- Phases overview
- Choosing Your Subject

- Phases overview
- Choosing Your Subject
- Registering Your Project

- Phases overview
- Choosing Your Subject
- Registering Your Project
- **Guidelines for Your Paper**

- Phases overview
- Choosing Your Subject
- Registering Your Project
- **Guidelines for Your Paper**
- **Building Your Project**

- Phases overview
- Choosing Your Subject
- **Registering Your Project**
- **Guidelines for Your Paper**
- **Building Your Project**
- **Delivering Your Project**

- Phases overview
- Choosing Your Subject
- **Registering Your Project**
- **Guidelines for Your Paper**
- **Building Your Project**
- Delivering Your Project
- Preparing the Project Presentation and Discussion

- Phases overview
- Choosing Your Subject
- Registering Your Project
- Guidelines for Your Paper
- **Building Your Project**
- Delivering Your Project
- Preparing the Project Presentation and Discussion

Interactive Data Visualization

Phases overview





Choosing your subject

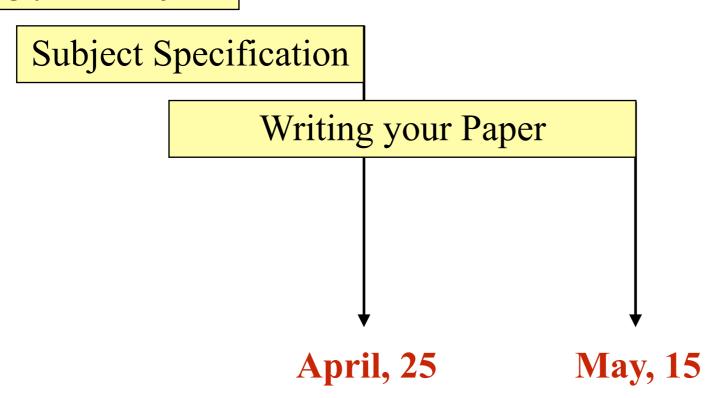
Subject Specification

Choosing your subject

Subject Specification

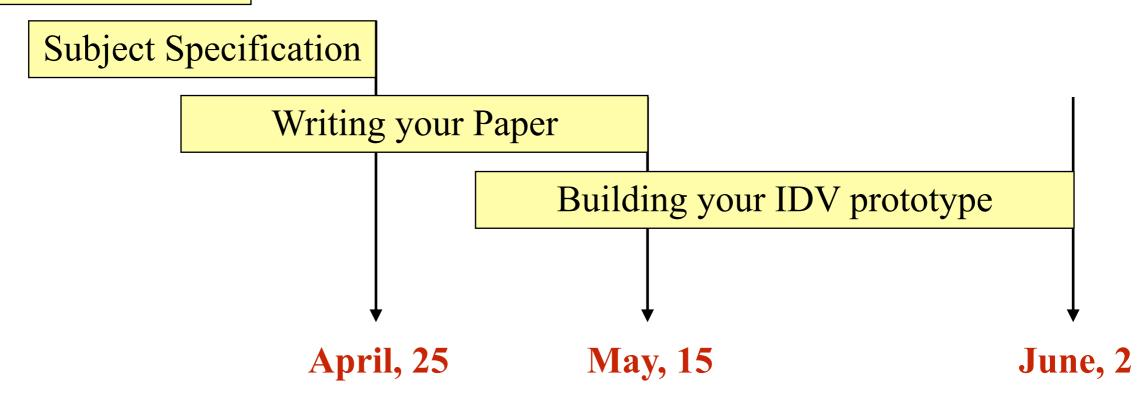
April, 25

Choosing your subject

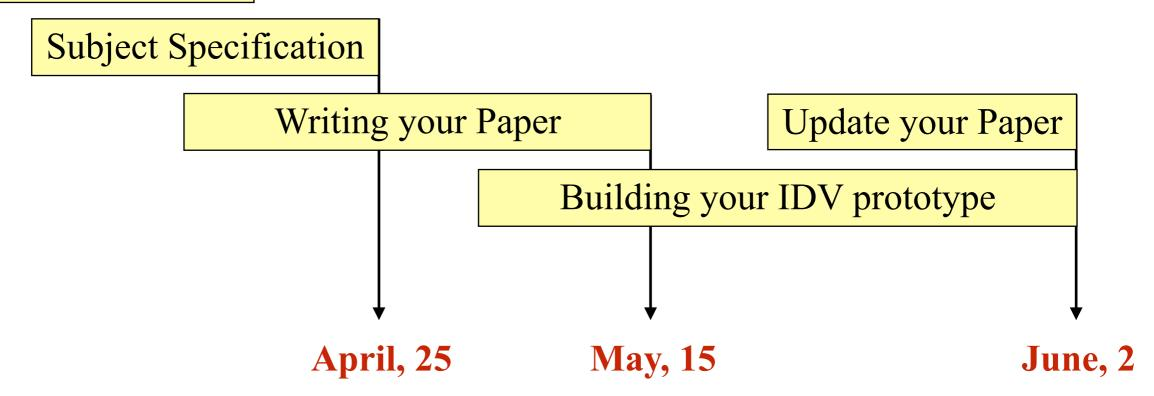




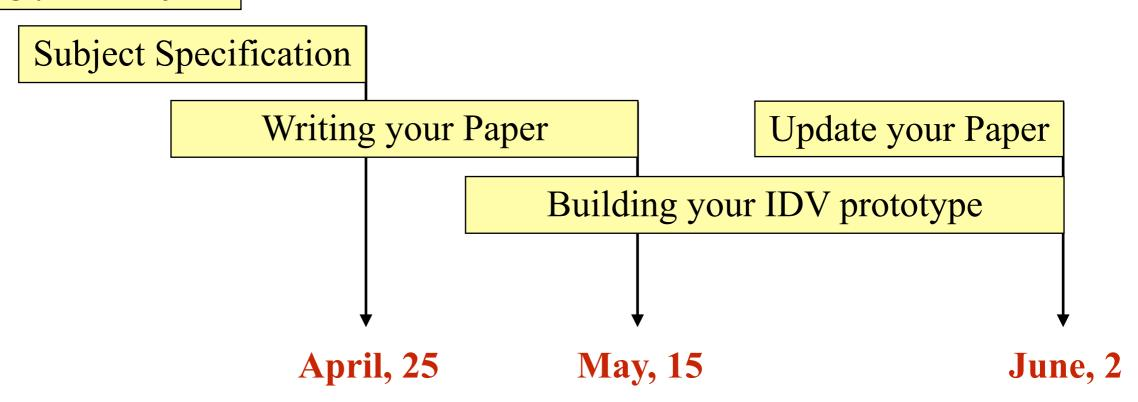
Choosing your subject



Choosing your subject



Choosing your subject



Oral Sessions: June 4th - 6th



Interactive Data Visualization

Choosing Your Subjects



Data

- https://www.kaggle.com/datasets
- Look for data-providers. For instance look at this:
 - https://sqlbelle.com/2015/01/16/data-sets-for-bianalyticsvisualization-projects/
 - https://www.springboard.com/blog/free-public-data-sets-data-science-project/
 - http://infosthetics.com
 - http://www.ipcc-data.org/observ/clim/cru_ts2_1.html



Data

- https://www.kaggle.com/datasets
- Look for data-providers. For instance look at this:
 - https://sqlbelle.com/2015/01/16/data-sets-for-bianalyticsvisualization-projects/
 - https://www.springboard.com/blog/free-public-data-sets-data-science-project/
 - http://infosthetics.com
 - http://www.ipcc-data.org/observ/clim/cru_ts2_1.html
- Questions that worth (at least to you) to be addressed

Data

- https://www.kaggle.com/datasets
- Look for data-providers. For instance look at this:
 - https://sqlbelle.com/2015/01/16/data-sets-for-bianalyticsvisualization-projects/
 - https://www.springboard.com/blog/free-public-data-sets-data-science-project/
 - http://infosthetics.com
 - http://www.ipcc-data.org/observ/clim/cru_ts2_1.html
- Questions that worth (at least to you) to be addressed
- Type of visualizations that can be useful

Data

- https://www.kaggle.com/datasets
- Look for data-providers. For instance look at this:
 - https://sqlbelle.com/2015/01/16/data-sets-for-bianalyticsvisualization-projects/
 - https://www.springboard.com/blog/free-public-data-sets-data-science-project/
 - http://infosthetics.com
 - http://www.ipcc-data.org/observ/clim/cru ts2 1.html
- Questions that worth (at least to you) to be addressed
- Type of visualizations that can be useful
- Papers that address the same or similar, or just related to the problems that you

consider





More detailed data is (in general) better than data at very coarser level

- More detailed data is (in general) better than data at very coarser level
- Many Categorial variables and some Numerical variables

- More detailed data is (in general) better than data at very coarser level
- Many Categorial variables and some Numerical variables
- Many thousands or few millions of rows

- More detailed data is (in general) better than data at very coarser level
- Many Categorial variables and some Numerical variables
- Many thousands or few millions of rows
- **Temporal Information is great!**

- More detailed data is (in general) better than data at very coarser level
- Many Categorial variables and some Numerical variables
- Many thousands or few millions of rows
- **Temporal Information is great!**
- **Geo-Spatial information is great!**

- More detailed data is (in general) better than data at very coarser level
- Many Categorial variables and some Numerical variables
- Many thousands or few millions of rows
- **Temporal Information is great!**
- **Geo-Spatial information is great!**
- **Both Temporal and Geo-Spatial Information is great!**

- More detailed data is (in general) better than data at very coarser level
- Many Categorial variables and some Numerical variables
- Many thousands or few millions of rows
- **Temporal Information is great!**
- **Geo-Spatial information is great!**
- **Both Temporal and Geo-Spatial Information is great!**
- Integration of other datasets may be a great idea



- **Describe the granularity**
 - What is the exact meaning of each row

- **Describe the granularity**
 - What is the exact meaning of each row
- Describe the most significant variables (meaning, domain, etc)

- **Describe the granularity**
 - What is the exact meaning of each row
- Describe the most significant variables (meaning, domain, etc)
- If Geo-Spatial data is present
 - **Extension**
 - **Spatial granularities**

- **Describe the granularity**
 - What is the exact meaning of each row
- Describe the most significant variables (meaning, domain, etc)
- If Geo-Spatial data is present
 - **Extension**
 - **Spatial granularities**
- If Temporal data is present
 - **Extension**
 - **Temporal granularities**

- **Describe the granularity**
 - What is the exact meaning of each row
- Describe the most significant variables (meaning, domain, etc)
- If Geo-Spatial data is present
 - **Extension**
 - **Spatial granularities**
- If Temporal data is present
 - **Extension**
 - **Temporal granularities**
- Size of your Data (number rows, number of columns, Mb)



- **Describe the granularity**
 - What is the exact meaning of each row
- Describe the most significant variables (meaning, domain, etc)
- If Geo-Spatial data is present
 - **Extension**
 - **Spatial granularities**
- If Temporal data is present
 - **Extension**
 - **Temporal granularities**
- Size of your Data (number rows, number of columns, Mb)
- **Format and Access**



If more than one dataset, how to integrate them

- If more than one dataset, how to integrate them
 - Relational glue?

- If more than one dataset, how to integrate them
 - Relational glue?
 - Spatial glue? Temporal glue?

- If more than one dataset, how to integrate them
 - Relational glue?
 - Spatial glue? Temporal glue?
 - Are they compatible (at Level of Detail)?

- If more than one dataset, how to integrate them
 - Relational glue?
 - Spatial glue? Temporal glue?
 - Are they compatible (at Level of Detail)?
 - **♦** Type of Join?

- If more than one dataset, how to integrate them
 - Relational glue?
 - Spatial glue? Temporal glue?
 - Are they compatible (at Level of Detail)?
 - Type of Join?
 - Union?



- If more than one dataset, how to integrate them
 - Relational glue?
 - Spatial glue? Temporal glue?
 - Are they compatible (at Level of Detail)?
 - **♦** Type of Join?
 - Union?
 - Networks?

- If more than one dataset, how to integrate them
 - Relational glue?
 - Spatial glue? Temporal glue?
 - Are they compatible (at Level of Detail)?
 - Type of Join?
 - Union?
 - Networks?
- Major data transformation is required?

- If more than one dataset, how to integrate them
 - Relational glue?
 - Spatial glue? Temporal glue?
 - Are they compatible (at Level of Detail)?
 - Type of Join?
 - Union?
 - Networks?
- Major data transformation is required?
 - Pivot data?

- If more than one dataset, how to integrate them
 - Relational glue?
 - Spatial glue? Temporal glue?
 - Are they compatible (at Level of Detail)?
 - Type of Join?
 - Union?
 - Networks?
- Major data transformation is required?
 - Pivot data?
 - Split?

- If more than one dataset, how to integrate them
 - Relational glue?
 - Spatial glue? Temporal glue?
 - Are they compatible (at Level of Detail)?
 - Type of Join?
 - Union?
 - Networks?
- Major data transformation is required?
 - Pivot data?
 - Split?
 - Data Conversion?





 Avoid simple questions that can be answered with a simple SQL query and the result also very simple (a number, a short list of nominal values, etc.)

- Avoid simple questions that can be answered with a simple SQL query and the result also very simple (a number, a short list of nominal values, etc.)
- If Spatial information is present then explore questions in spatial terms

- Avoid simple questions that can be answered with a simple SQL query and the result also very simple (a number, a short list of nominal values, etc.)
- If Spatial information is present then explore questions in spatial terms
- If Temporal information is present then explore questions in temporal terms; questions about evolution; about comparing



- Avoid simple questions that can be answered with a simple SQL query and the result also very simple (a number, a short list of nominal values, etc.)
- If Spatial information is present then explore questions in spatial terms
- If Temporal information is present then explore questions in temporal terms; questions about evolution; about comparing
- Try to find question that enable comparison



- Avoid simple questions that can be answered with a simple SQL query and the result also very simple (a number, a short list of nominal values, etc.)
- If Spatial information is present then explore questions in spatial terms
- If Temporal information is present then explore questions in temporal terms; questions about evolution; about comparing
- Try to find question that enable comparison
 - ♦ Between subsets of your data (previous years, other regions, other classes, etc.)



- Avoid simple questions that can be answered with a simple SQL query and the result also very simple (a number, a short list of nominal values, etc.)
- If Spatial information is present then explore questions in spatial terms
- If Temporal information is present then explore questions in temporal terms; questions about evolution; about comparing
- Try to find question that enable comparison
 - ♦ Between subsets of your data (previous years, other regions, other classes, etc.)
 - ♦ With internal references (average, specific time moment, specific class, etc.)

- Avoid simple questions that can be answered with a simple SQL query and the result also very simple (a number, a short list of nominal values, etc.)
- If Spatial information is present then explore questions in spatial terms
- If Temporal information is present then explore questions in temporal terms; questions about evolution; about comparing
- Try to find question that enable comparison
 - ♦ Between subsets of your data (previous years, other regions, other classes, etc.)
 - ♦ With internal references (average, specific time moment, specific class, etc.)
 - With external references (other datasets, eventually more granular level)



- Avoid simple questions that can be answered with a simple SQL query and the result also very simple (a number, a short list of nominal values, etc.)
- If Spatial information is present then explore questions in spatial terms
- If Temporal information is present then explore questions in temporal terms; questions about evolution; about comparing
- Try to find question that enable comparison
 - ♦ Between subsets of your data (previous years, other regions, other classes, etc.)
 - With internal references (average, specific time moment, specific class, etc.)
 - With external references (other datasets, eventually more granular level)
- Questions looking for correlations between variables.



Interactive Data Visualization

Registering you subject



Registering you subject

ORGANIZE YOUR SHARED FOLDER

- Data and Workbooks
- Papers and PDFs
- Project Paper
 - Name the files like VID-GNN-2020.MM.DD-Paper.pdf

Registering you subject

ORGANIZE YOUR SHARED FOLDER

- Data and Workbooks
- Papers and PDFs
- Project Paper
 - Name the files like VID-GNN-2020.MM.DD-Paper.pdf

- Your subject registration is part of your paper
 - **♦ Title and Abstract**
 - Introduction
 - Research questions
 - Dataset(s)



Registering you subject

ORGANIZE YOUR SHARED FOLDER

- Data and Workbooks
- Papers and PDFs
- Project Paper
 - Name the files like VID-GNN-2020.MM.DD-Paper.pdf

- Your subject registration is part of your paper
 - **♦ Title and Abstract**
 - Introduction

VID-GNN-2020.MM.DD-Subject-Registration.pdf

- Research questions
- Dataset(s)



Interactive Data Visualization


Guidelines for Your Paper



Format and writing tools

- Format, Latex and OverLeaf
- https://www.overleaf.com/latex/templates/association-for-computing-machinery-acm-

sig-conference-proceedings-template/bmvfhcdnxfty





- Title and Abstract
- Introduction
- Research questions
- Dataset(s)



- Title and Abstract
- Introduction
- Research questions
- Dataset(s)
- State of the art



- Title and Abstract
- Introduction
- Research questions
- Dataset(s)
- State of the art
- Proposal

- Title and Abstract
- Introduction
- Research questions
- Dataset(s)
- State of the art
- Proposal
- Evaluation and Conclusions

- Title and Abstract
- Introduction
- Research questions
- Dataset(s)
- State of the art
- Proposal
- Evaluation and Conclusions
- References and footnotes



Title and Abstract

Title

- Not to mention "project on idv"
- First summary of your paper

Title and Abstract

Title

- Not to mention "project on idv"
- First summary of your paper

Abstract

- What is about the paper
- Used Data Sets.
- Idea of the research questions
- Summary of the proposal



Subject (what is; why is relevant; motivation)

- Subject (what is; why is relevant; motivation)
- If necessary: concepts to understand the paper



- Subject (what is; why is relevant; motivation)
- If necessary: concepts to understand the paper
- Overview of the datasets

- Subject (what is; why is relevant; motivation)
- If necessary: concepts to understand the paper
- Overview of the datasets
- Overview of the RQ and objectives

- Subject (what is; why is relevant; motivation)
- If necessary: concepts to understand the paper
- Overview of the datasets
- Overview of the RQ and objectives
- Paper organization overview

Research questions



Research questions

It is essential that in the previous sections is already present the

information necessary to:

- Understand the RQ
- Evaluate if its feasible

Research questions

- It is essential that in the previous sections is already present the
 - information necessary to:
 - Understand the RQ
 - Evaluate if its feasible
- Try to think about RQ that are not solved by a DB query

Data Set



Data Set

- In the text a detailed overview and somewhat compact.
 - Number of records
 - Spatial and Temporal extent and resolution
 - Size
 - Subsets

Data Set

- In the text a detailed overview and somewhat compact.
 - Number of records
 - Spatial and Temporal extent and resolution
 - Size
 - Subsets
- In annex a table describing each field.



All important concepts were presented during the introduction



- All important concepts were presented during the introduction
- Related papers or works
 - Same or similar datasets
 - Some or similar research questions
 - Papers and Web



- All important concepts were presented during the introduction
- Related papers or works
 - Same or similar datasets
 - Some or similar research questions
 - Papers and Web
- Clear and synthetic descriptions

- All important concepts were presented during the introduction
- Related papers or works
 - Same or similar datasets
 - Some or similar research questions
 - Papers and Web
- Clear and synthetic descriptions
- Show and describe images





Can be updated with the process of implementing



- Can be updated with the process of implementing
- Has to be very clear the goals of each component and has to be justified



- Can be updated with the process of implementing
- Has to be very clear the goals of each component and has to be justified
- Show / Don't tell



- Can be updated with the process of implementing
- Has to be very clear the goals of each component and has to be justified
- Show / Don't tell
- Use also images

- Can be updated with the process of implementing
- Has to be very clear the goals of each component and has to be justified
- Show / Don't tell
- Use also images
- Dashboards

- Can be updated with the process of implementing
- Has to be very clear the goals of each component and has to be justified
- Show / Don't tell
- Use also images
- Dashboards
- Stories





Use bibtex.



- Use bibtex.
- Use a tool to manage your library

- Use bibtex.
- Use a tool to manage your library
- Citations in appropriate context



- Use bibtex.
- Use a tool to manage your library
- Citations in appropriate context
- References do sites and wikipedia using footnotes

